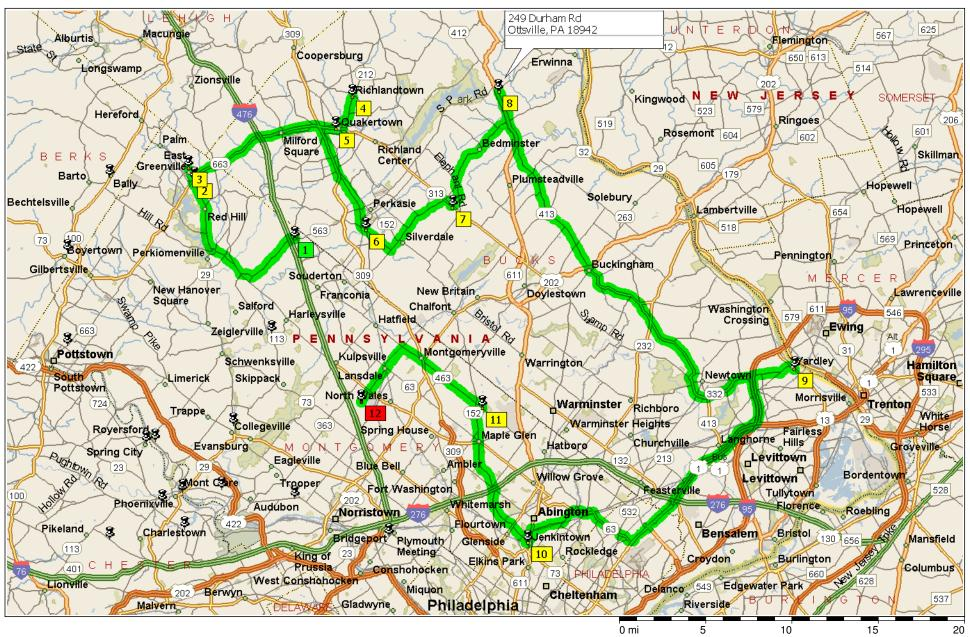
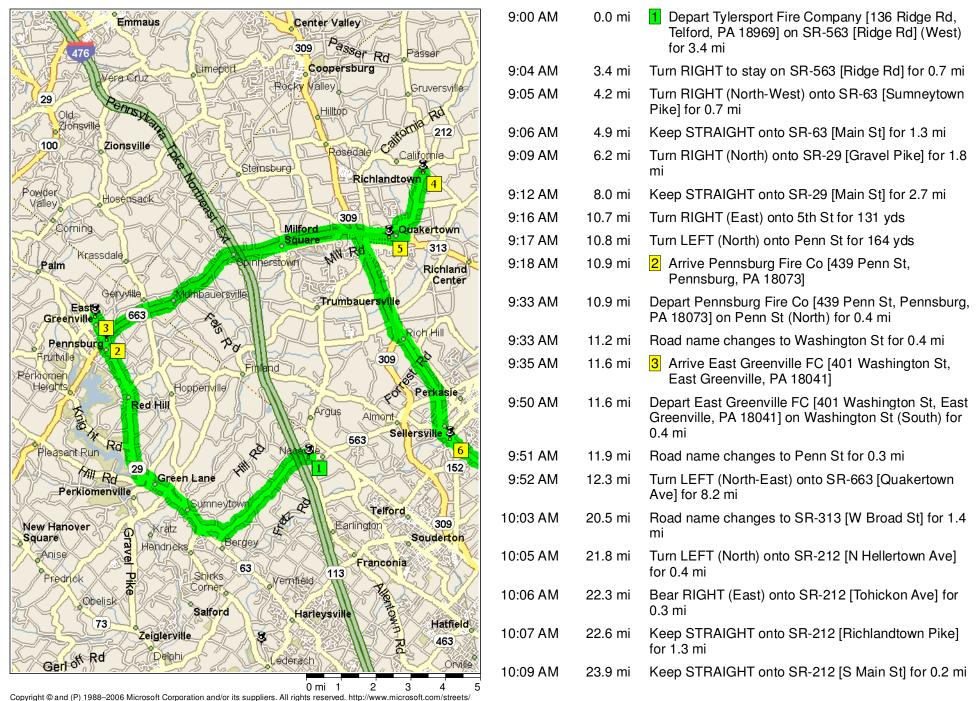
2010 Alphabet Day 1

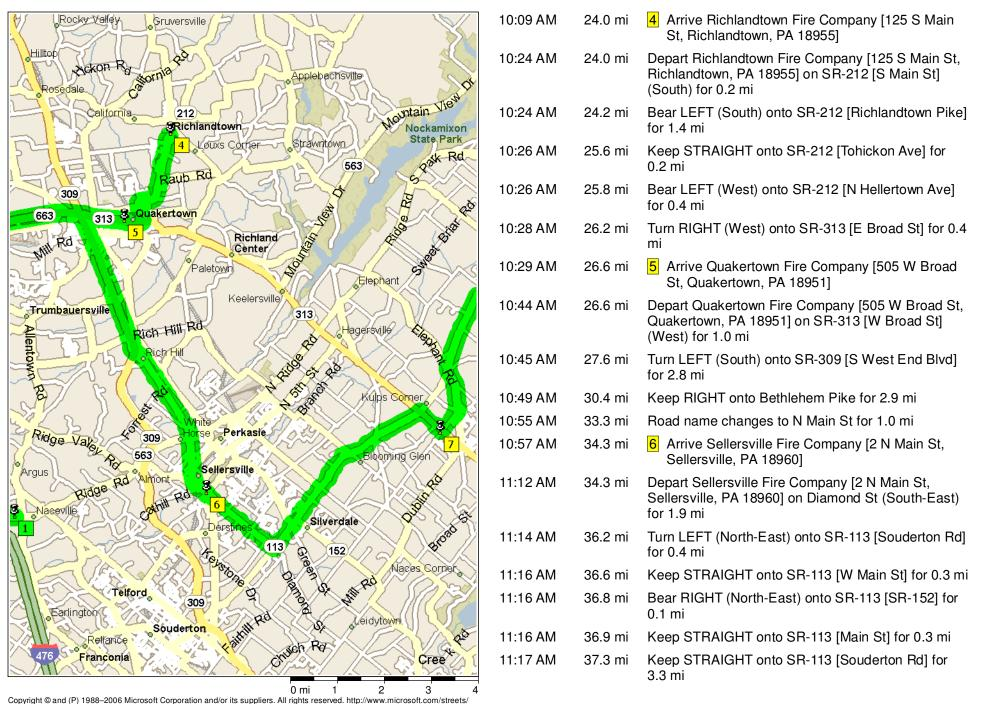
121.9 miles; 5 hours, 46 minutes



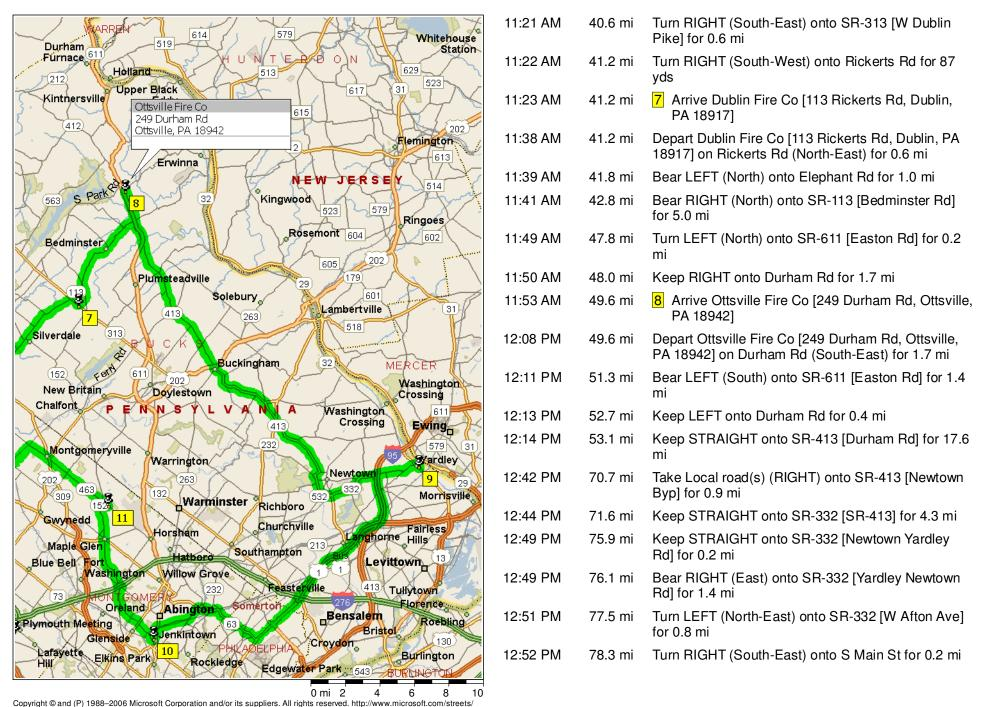
Copyright © and (P) 1988–2006 Microsoft Corporation and/or its suppliers. All rights reserved. http://www.microsoft.com/streets/
Portions © 1990–2006 InstallShield Software Corporation. All rights reserved. Certain mapping and direction data © 2005 NAVTEQ. All rights reserved. The Data for areas of Canada includes information taken with permission from Canadian authorities, including: © Her Majesty the Queen in Right of Canada, © Queen's Printer for Ontario. NAVTEQ and NAVTEQ ON BOARD are trademarks of NAVTEQ. © 2005 Tele Atlas North America, Inc. All rights reserved. Tele Atlas and Tele Atlas North America are trademarks of Tele Atlas. Inc.



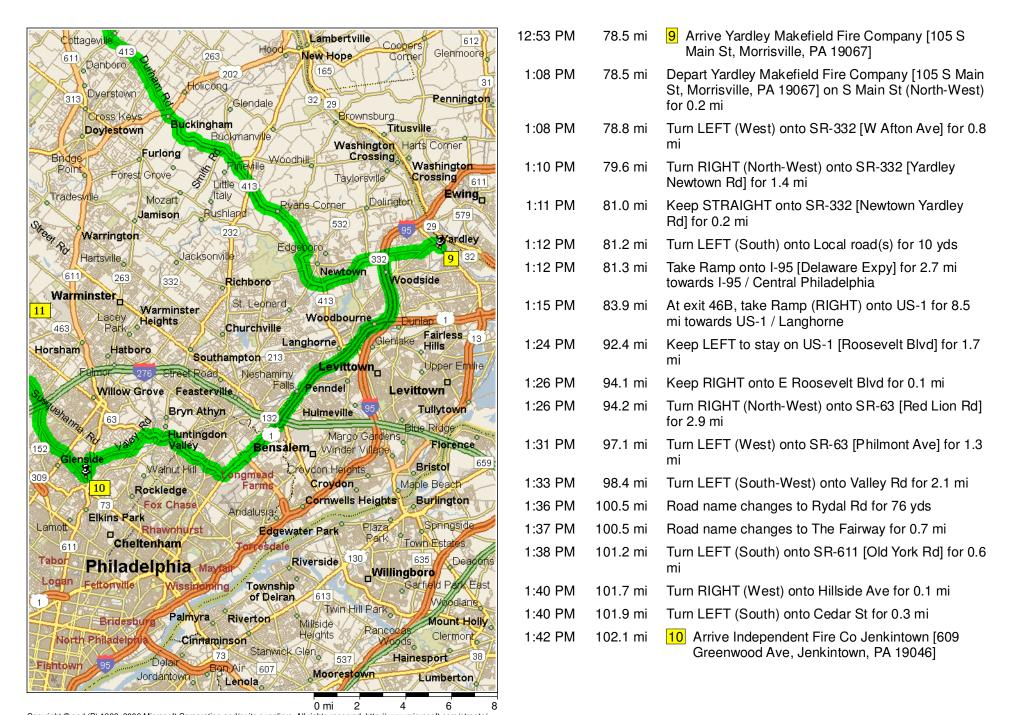
Copyright © and (P) 1986–2006 inicrosoft Corporation and/or its suppliers. All rights reserved. http://www.filicrosoft.com/siteets/ Portions © 1990–2006 InstallShield Software Corporation. All rights reserved. Certain mapping and direction data © 2005 NAVTEQ. All rights reserved. The Data for areas of Canada includes information taken with permission from Canadian authorities, including: © Her Majesty the Queen in Right of Canada, © Queen's Printer for Ontario. NAVTEQ and NAVTEQ ON BOARD are trademarks of NAVTEQ. © 2005 Tele Atlas North America, Inc. All rights reserved. Tele Atlas and Tele Atlas North America are trademarks of Tele Atlas. Inc.



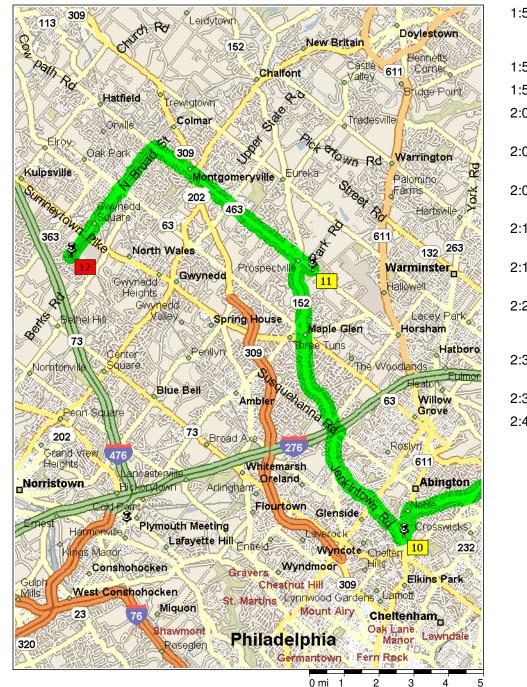
Copyright © and (P) 1986–2006 inicrosoft Corporation and/or its suppliers. All rights reserved. http://www.filicrosoft.com/siteets/ Portions © 1990–2006 InstallShield Software Corporation. All rights reserved. Certain mapping and direction data © 2005 NAVTEQ. All rights reserved. The Data for areas of Canada includes information taken with permission from Canadian authorities, including: © Her Majesty the Queen in Right of Canada, © Queen's Printer for Ontario. NAVTEQ and NAVTEQ ON BOARD are trademarks of NAVTEQ. © 2005 Tele Atlas North America, Inc. All rights reserved. Tele Atlas and Tele Atlas North America are trademarks of Tele Atlas. Inc.



Copyright © and (P) 1986–2006 inicrosoft Corporation and/or its suppliers. All rights reserved. http://www.filicrosoft.com/siteets/ Portions © 1990–2006 InstallShield Software Corporation. All rights reserved. Certain mapping and direction data © 2005 NAVTEQ. All rights reserved. The Data for areas of Canada includes information taken with permission from Canadian authorities, including: © Her Majesty the Queen in Right of Canada, © Queen's Printer for Ontario. NAVTEQ and NAVTEQ ON BOARD are trademarks of NAVTEQ. © 2005 Tele Atlas North America, Inc. All rights reserved. Tele Atlas and Tele Atlas North America are trademarks of Tele Atlas. Inc.



Copyright © and (P) 1988–2006 Microsoft Corporation and/or its suppliers. All rights reserved. http://www.microsoft.com/streets/
Portions © 1990–2006 InstallShield Software Corporation. All rights reserved. Certain mapping and direction data © 2005 NAVTEQ. All rights reserved. The Data for areas of Canada includes information taken with permission from Canadian authorities, including: © Her Majesty the Queen in Right of Canada, © Queen's Printer for Ontario. NAVTEQ and NAVTEQ on BOARD are trademarks of NAVTEQ. © 2005 Tele Atlas North America, Inc. All rights reserved. Tele Atlas and Tele Atlas North America are trademarks of Tele Atlas. Inc.



1:57 PM	102.1 mi	Depart Independent Fire Co Jenkintown [609 Greenwood Ave, Jenkintown, PA 19046] on Greenwood Ave (West) for 174 yds
1:57 PM	102.2 mi	Turn RIGHT (North) onto Walnut St for 0.5 mi
1:58 PM	102.7 mi	Road name changes to Jenkintown Rd for 2.4 mi
2:03 PM	105.1 mi	Keep STRAIGHT onto SR-152 [S Limekiln Pike] for 1.0 mi
2:05 PM	106.1 mi	Turn LEFT (North-West) onto SR-152 [Susquehanna Rd] for 0.1 mi
2:05 PM	106.3 mi	Bear RIGHT (North) onto SR-152 [Limekiln Pike] for 5.3 mi
2:12 PM	111.5 mi	Turn RIGHT (South-East) onto SR-463 [Horsham Rd] for 0.5 mi
2:13 PM	112.1 mi	11 Arrive Horsham Fire Company (15B) [1023 Horsham Rd, Horsham, PA 19044]
2:28 PM	112.1 mi	Depart Horsham Fire Company (15B) [1023 Horsham Rd, Horsham, PA 19044] on SR-463 [Horsham Rd] (West) for 4.4 mi
2:36 PM	116.5 mi	Bear RIGHT (North-West) onto SR-463 [Cowpath Rd] for 1.4 mi
2:38 PM	117.9 mi	Turn LEFT (South-West) onto (N) Broad St for 4.0 mi
2:46 PM	121.9 mi	12 Arrive Upper Gwynned Fire Co [Garfield Ave, Lansdale, PA 19446]